


WITHOUT WARNING!

CENTRAL & EASTERN U.S. EDITION





CENTRAL & EASTERN U.S. EDITION


Story by ALTHEA RIZZO
Script by JEREMY BARLOW
Art and Cover by DAVID HAHN
Letters by NATE PIEKOS OF BLAMBOT®

Publisher MIKE RICHARDSON
Editor SHANTEL LAROCQUE
Associate Editor BRETT ISRAEL
Designers KAT LARSON & PATRICK SATTERFIELD
Digital Art Technician SAMANTHA HUMMER

This publication was originally developed by the Oregon Office of Emergency Management and the Cascadia Region Earthquake Workgroup. Contents adapted with permission. Special thanks to Maximilian Dixon, Heidi Kandathil, Teron Moore, Althea Rizzo, John Schelling, Pascal Schuback, Megan Sexton, the Federal Emergency Management Agency, and the National Earthquake Hazards Reduction Program.

Support for this publication was provided by the U.S. Department of Homeland Security, Federal Emergency Management Agency, under the National Earthquake Hazards Reduction Program (NEHRP). Points of view or opinions expressed in this document are those of the authors and do not necessarily represent the official position or policies of the Federal government.

WITHOUT WARNING!, September 2020. Published by Dark Horse Comics LLC, 10956 SE Main Street, Milwaukie, Oregon 97222. Text and illustrations Without Warning! © 2020 Cascadia Region Earthquake Workgroup and Oregon State Office of Emergency Management. Central & Eastern U.S. Edition © 2020 Central U.S. Earthquake Consortium, Alabama Emergency Management Agency, Arkansas Division of Emergency Management, Indiana Department of Homeland Security, Mississippi Emergency Management Agency, Missouri State Emergency Management Agency, North Carolina Emergency Management, and the Tennessee Emergency Management Agency. Dark Horse Comics® and the Dark Horse logo are trademarks of Dark Horse Comics LLC, registered in various categories and countries. All rights reserved. No portion of this publication may be reproduced or transmitted, in any form or by any means, without the express written permission of Dark Horse Comics LLC. Names, characters, places, and incidents featured in this publication either are the product of the author's imagination or are used fictitiously. Any resemblance to actual persons (living or dead), events, institutions, or locales, without satiric intent, is coincidental. Printed in the United States of America.





































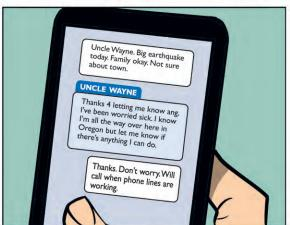



























































EARTHQUAKE PREPAREDNESS INFORMATION

BEFORE THE EARTHQUAKE

- ☐ Visit Ready.gov/make-a-plan.
- Make a plan, and make sure everyone in your family knows it.
- □ Practice it together.
- Buy or assemble an emergency kit.
- Secure objects around your home, such as furniture or appliances, to prevent injury.
- □ Register and participate in the Great ShakeOut earthquake drill at ShakeOut.org.

DURING THE EARTHQUAKE

☐ Drop, cover your head, and hold on.

AFTER THE EARTHOUAKE

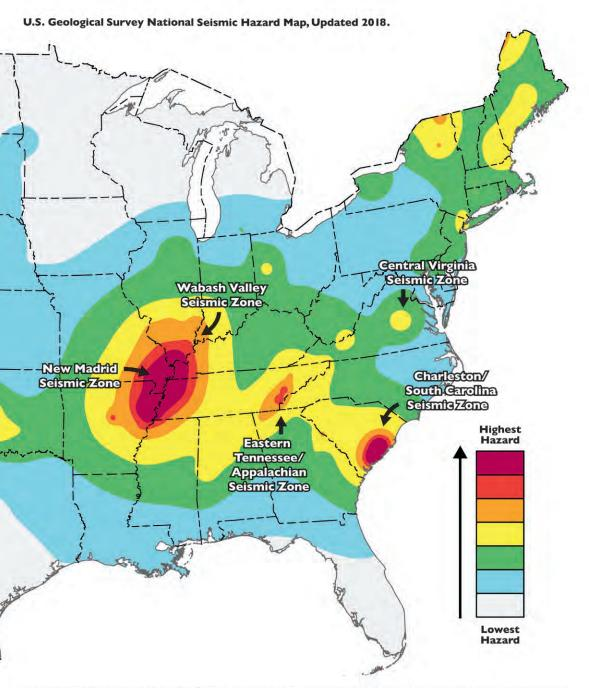
- ☐ Always follow your plan.
- □ Communicate with others around you.
- ☐ Have an out-of-state emergency contact saved and practice calling them.
- You may not be able to call across town, but out-of-state calls should go through. Texts often go through when calls don't, so text first, talk second.
- ☐ If you are near the coast or on a beach and feel an earthquake, move to safety on higher ground as fast as possible a tsunami may be on the way.

You can do so many things to help keep your family and neighbors safe during and after an earthquake.

- ☐ Start a Teen CERT group at your school.
- ☐ Take a first-aid class.
- Organize your neighborhood.
- ☐ Ask your parents and teachers what their plans are and then practice with them.

ADDITIONAL RESOURCES

- ☐ Visit www.earthquakecountry.org/sevensteps for more information on earthquake preparedness and safety.
- ☐ Visit www.ready.gov/cert for more information on joining or starting a local Community Emergency Response Team (CERT).
- ☐ Visit www.cusec.org/publications/preparedness/go-kit-passport.pdf to download a booklet where you can keep important information you may need in the event of an emergency.

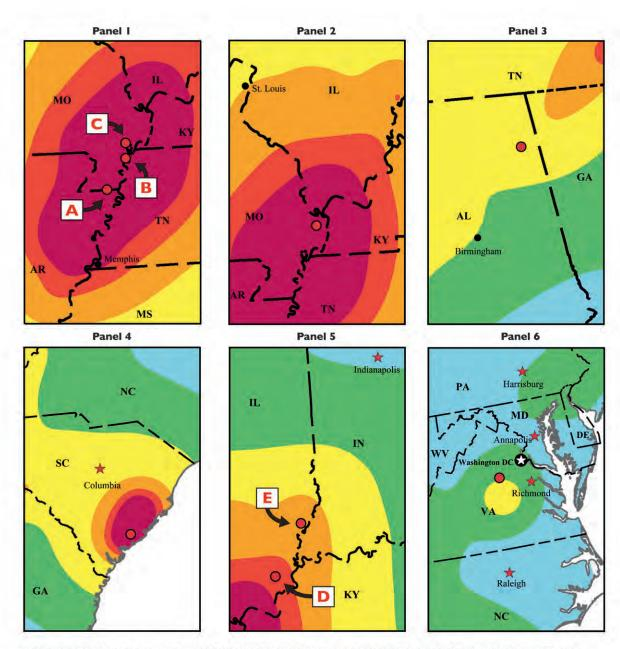


AN EARTHQUAKE IS CAUSED BY A SUDDEN SLIP ON A FAULT (FRACTURE OR ZONE OF FRACTURES BETWEEN TWO BLOCKS OF ROCK) BELOW THE SURFACE OF THE EARTH, SOME FAULTS ARE CLOSE TO THE SURFACE AND OTHERS ARE DEEPLY BURIED. EARTHQUAKES RELEASE ENERGY IN WAVES THAT TRAVEL THROUGH THE EARTH'S CRUST, THESE WAVES ARE THE ONES THAT CAUSE DAMAGE AND SHAKING FELT AT THE SURFACE. ENERGY RELEASED BY AN EARTHQUAKE BELOW THE SURFACE IS DESCRIBED AS MAGNITUDE, WHAT IS FELT AT THE SURFACE BY PEOPLE IS KNOWN AS INTENSITY, AN EARTHQUAKE HAS ONLY ONE MAGNITUDE, BUT THE INTENSITY FELT BY PEOPLE CAN VARY DEPENDING ON A NUMBER OF CONDITIONS.

LIQUEFACTION IS A PROCESS BY WHICH WATER-SATURATED SEDIMENT TEMPORARILY LOSES STRENGTH AND ACTS AS A FLUID, LIKE WHEN YOU WIGGLE YOUR TOES IN THE WET SAND NEAR THE WATER AT THE BEACH. THIS EFFECT CAN BE CAUSED BY EARTHQUAKE SHAKING.

MANY PEOPLE THINK EARTHQUAKES ONLY HAPPEN ON THE WEST COAST. THERE IS ALSO AN EARTHQUAKE HAZARP AND RISK EAST OF THE ROCKY MOUNTAINS, THERE ARE SEVERAL SEISMIC ZONES THAT HAVE, IN THE PAST, PROPUCED LARGE PAMAGING EARTHQUAKES. IF SIMILAR SIZEP EARTHQUAKES WERE TO OCCUR TOPAY THERE COULD BE WIPE SPREAD PAMAGE AND LOSSES.

FOR MORE INFORMATION ABOUT EARTHQUAKES, VISIT earthquake.usgs.gov.



HERE, WE HIGHLIGHT THE FIVE MAJOR SEISMIC ZONES IN THE CENTRAL AND EASTERN U.S. WHERE SOME OF THE LARGEST EARTHQUAKES IN THE COUNTRY HAVE OCCURRED. LISTED BELOW ARE SOME SIGNIFICANT EARTHQUAKES THAT HAVE OCCURRED IN THE LAST SEVERAL HUNDRED YEARS. IN THE EARLY 1800S, SEVERAL VERY LARGE EARTHQUAKES STRUCK THE NEW MADRID SEISMIC ZONE, ALONG THE MISSISSIPPI RIVER VALLEY. IN 1886, A MAJOR EARTHQUAKE OCCURRED IN CHARLESTON, SOUTH CAROLINA, CAUSING CATASTROPHIC DAMAGE TO THE CITY OF CHARLESTON. DAMAGING EARTHQUAKES HAVE ALSO OCCURRED IN THE WABASH VALLEY, EAST TENNESSEE/APPALACHIAN, AND CENTRAL VIRGINIA SEISMIC ZONES. ALTHOUGH THEY DON'T HAPPEN VERY OFTEN, IT IS IMPORTANT THAT WE ARE PREPARED IN CASE A DAMAGING EARTHQUAKE STRIKES AGAIN. FOR MORE INFORMATION ON EARTHQUAKE HAZARDS AND PREPAREDNESS VISIT WWW.cusec.org.

- PANEL 1: NEW MADRID EARTHQUAKES OF 1811-1812

 - A) DECEMBER 12, 1811. MAGNITUDE 7.6 B) JANUARY 23, 1812. MAGNITUDE 7.3 C) FEBRUARY 7, 1812. MAGNITUDE 7.5
- PANEL 2: CHARLESTON, MISSOURI EARTHQUAKE, OCTOBER 31, 1895. MAGNITUDE 6.6
- PANEL 3: FORT PAYNE, ALABAMA EARTHQUAKE, APRIL 29, 2003. MAGNITUDE 4.6
- PANEL 4: CHARLESTON, SOUTH CAROLINA EARTHQUAKE, SEPTEMBER 1, 1886. MAGNITUDE 7.0
- PANEL 5: SOUTHERN ILLINOIS EARTHQUAKES D) SOUTHERN ILLINOIS, NOVEMBER 9, 1968. MAGNITUDE 5.4
 - E) MOUNT CARMEL, ILLINOIS, APRIL 18, 2008. MAGNITUDE 5.2
- PANEL 6: MINERAL, VIRGINIA EARTHQUAKE, AUGUST 23, 2011. MAGNITUDE 5.8



RECOMMENDED SUPPLIES TO INCLUDE IN A BASIC EMERGENCY KIT:

- ☐ Water (one gallon of water per person, per day, for drinking and sanitation)
- ☐ Food (at least a three-day supply of nonperishable food)
- ☐ Can opener (if kit contains canned food)
- Prescribed medications
- ☐ Battery-powered radio and NOAA Weather Radio with tone alert, and extra batteries for both
- Flashlight and extra batteries
- ☐ First-aid kit
- ☐ Whistle to signal for help
- ☐ Infant formula and diapers (if you have an infant)
- ☐ Moist towelettes, garbage bags, and plastic ties for personal sanitation
- ☐ Dust mask or cotton T-shirt, to help filter the air
- ☐ Plastic sheeting and duct tape to create shelter
- Wrench or pliers to turn off utilities
- Important family documents, such as insurance policies, identification, and bank account records, in a waterproof portable container

This publication has been provided by the Indiana Department of Homeland Security. For More information on how to prepare for earthquakes and other disasters, visit www.in.gov/dhs.









