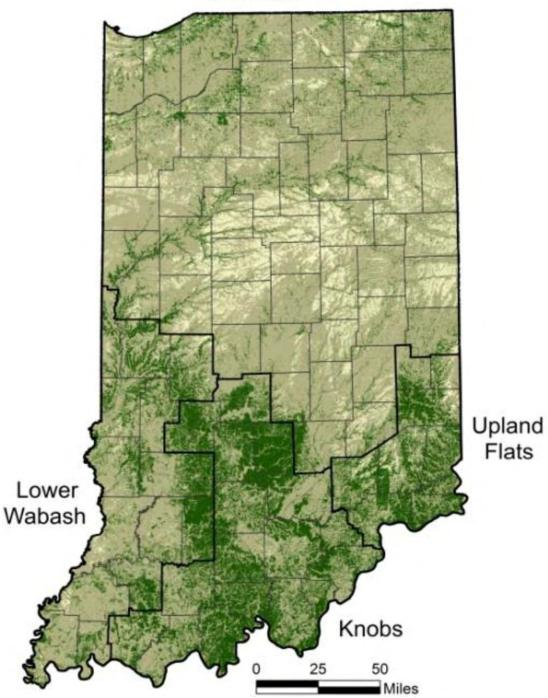
# Indiana Department of Natural Resources Northern Division of Forestry



#### Indiana Forestland

### **ACRES**

4.9 M acres

3% increase since 2009

4.1 M acres private (84%)

391 K acres state & local (8%)

380 K acres federal (7.4%)

161 K acres Reserved (3%)

### FOREST TYPE/TREES

71% Oak – Hickory Type

Sugar Maple - 360M trees

Red Maple - 110M trees

### **VOLUME**

Yellow Poplar - 1.24 B cu.ft.

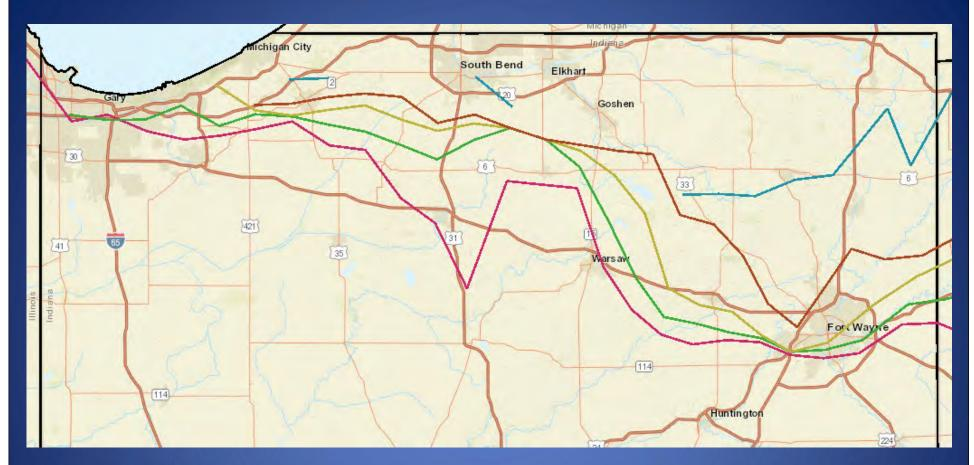
### MORTALITY (2014)

1.4% of net volume

= 30.4% increase 2009-2014

1. Black Oak; 2. Yellow Poplar; 3.

White Ash; 4. Sugar Maple



Gypsy Moth 2017

Moth lines in northern Indiana
1,3,10, 30 moth line from south to north

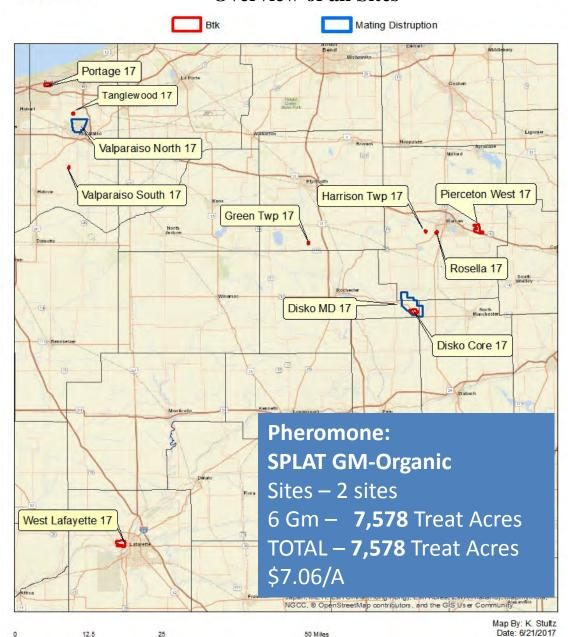
For the past 30+ years gypsy moth has not moved below U.S. Hwy 30



#### 2017 Gypsy Moth Treatment Sites Overview of all Sites



Data Sources: IDNR/STS Foundation



# B.t.k. Aerial treatment: Foray 76B

9 Sites Total

STS - 4 sites - 2 apps. 4 sites - 1 app.

25 BIU

1,563 Treat Acres
2,248 Treat Acres – all apps.
1st app. May 12th, (8 sites – 763 A)
2nd app. May 16th, (4 sites – 685 A)

Eradication - 1 site x 1 app.

36 BIU

– 800 Treat Acres

1st app. May 7th

Total treat acres - 2,363

Total treat acres all apps. - 3,048

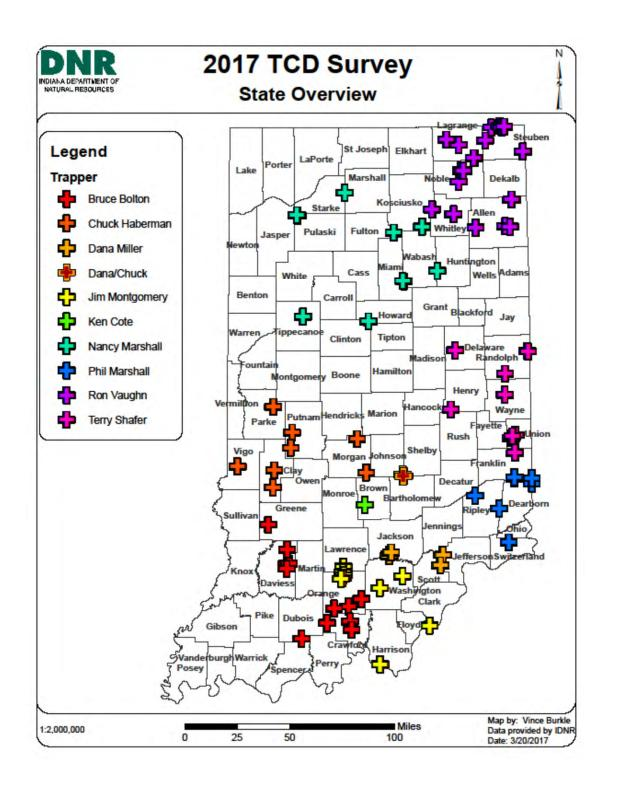
\$34.41/A/app for STS

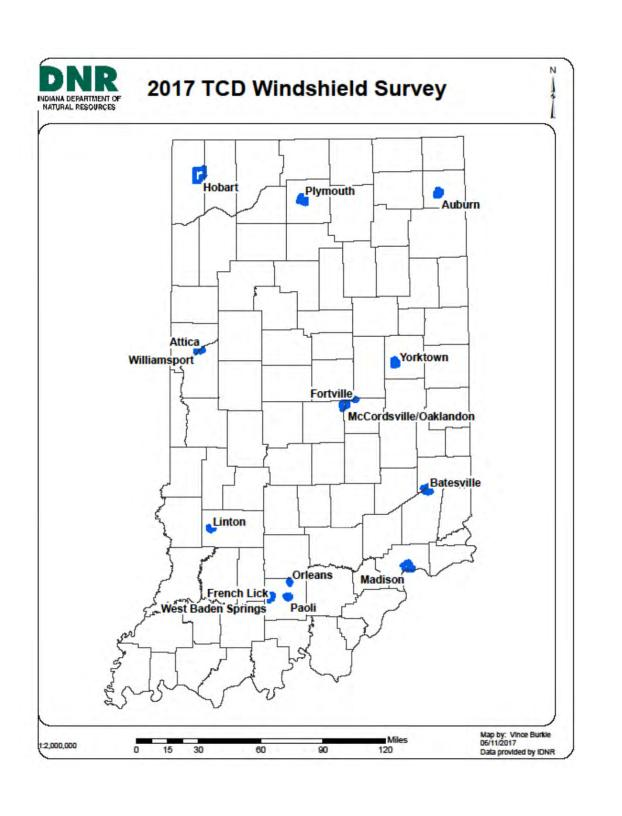
\$42.53/A/app for Eradication

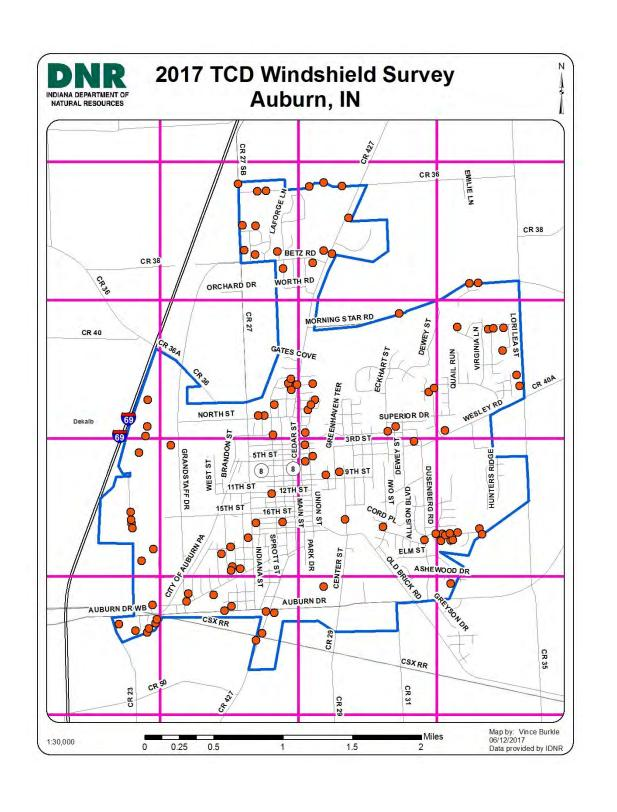
\$77,353.68 STS

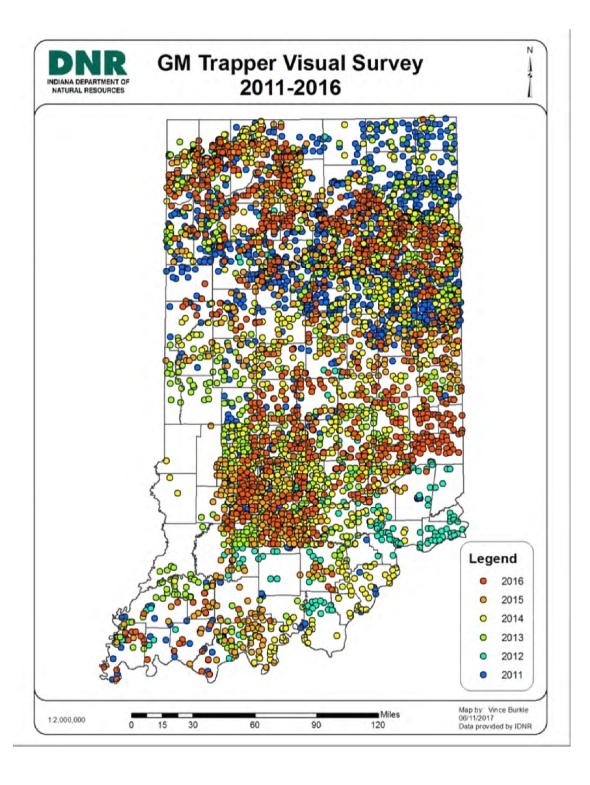
\$34,024.00 Eradication\$

\$111,377.68 total







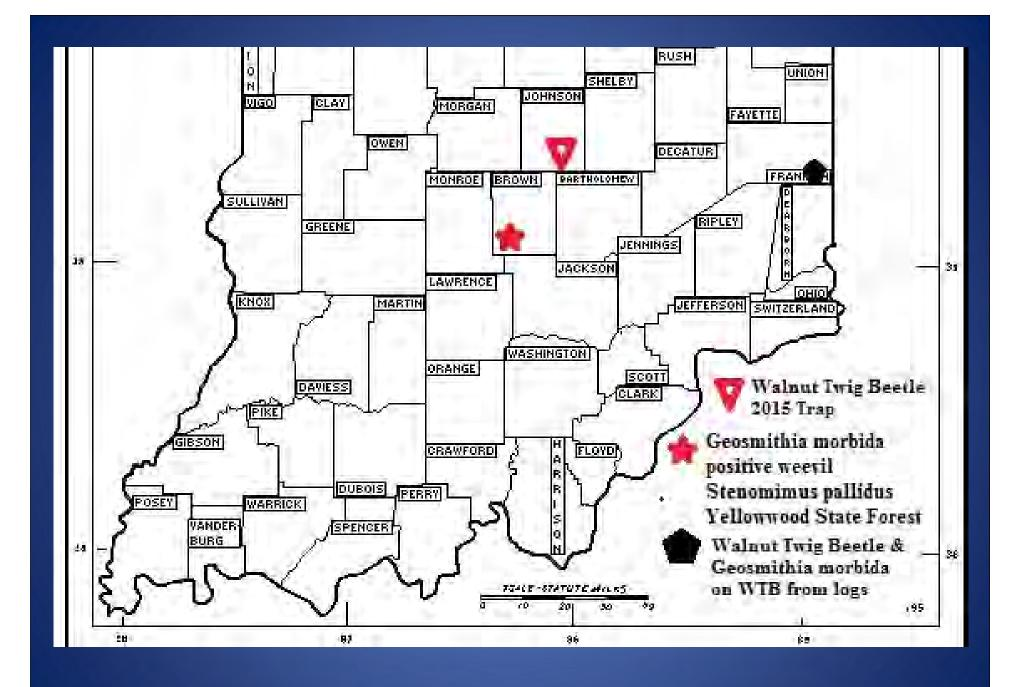


808 walnut trees surveyed in 2016

6419 walnut trees surveyed since 2011

289 trees since 2011 recorded as having some sort of symptom

(yellowing, dead branches, brown leaves etc; none considered to be TCD but trees will continue to be evaluated)

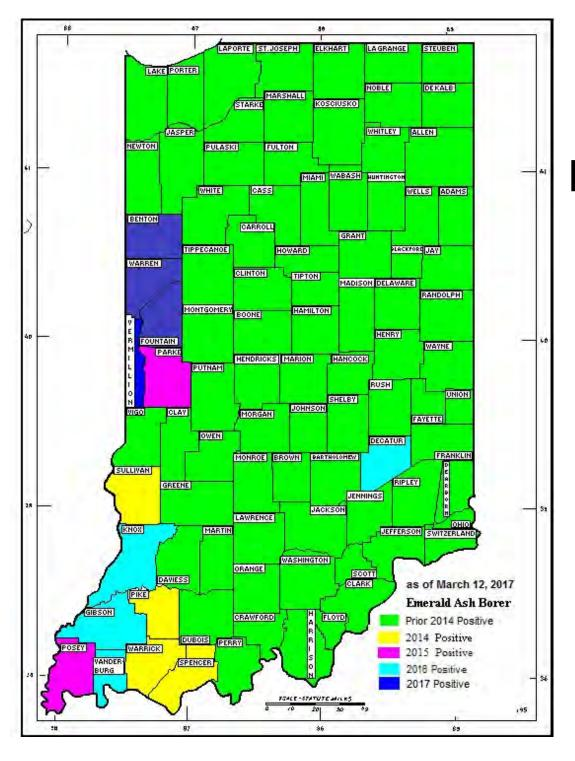




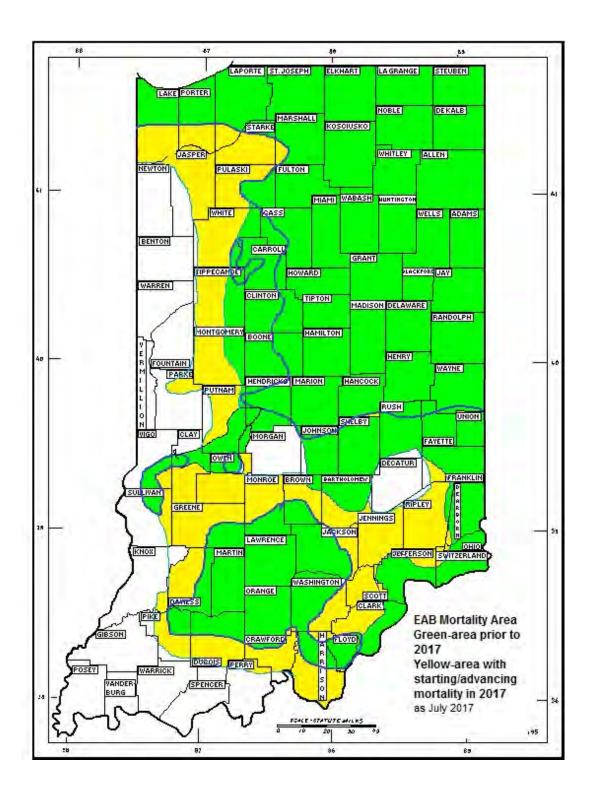
# **Thousand Cankers Disease**

### **Thousand Cankers Disease**

- WTB has NOT BEEN DETECTED AND CONFIRMED from a walnut tree in Indiana.
- Geosmithia morbida has NOT BEEN DETECTED AND CONFIRMED from a walnut tree in Indiana.



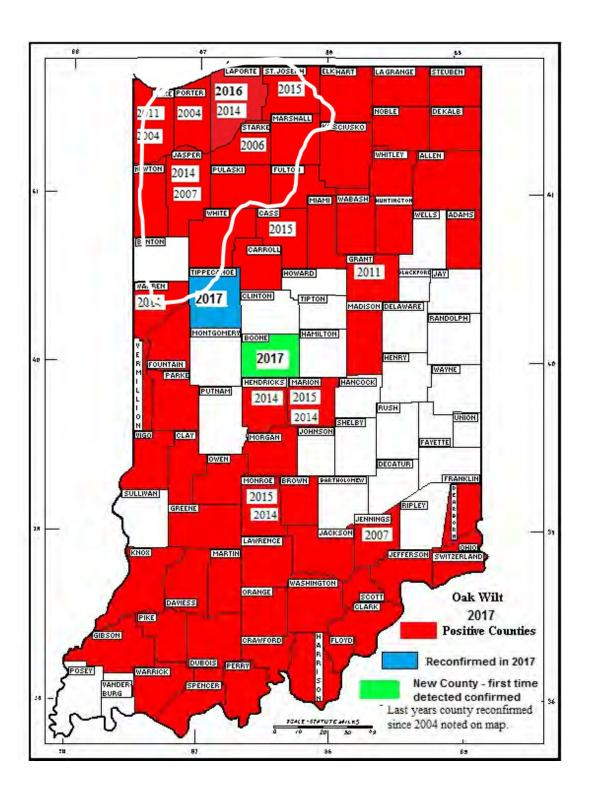
## Emerald Ash Borer



### Emerald Ash Borer Mortality




























### LAKE PORTER NOBLE DEKALB WHITLEY ALLEN FULTON MIAMI WABASH HUHTINGTON CASS WELLS ADAMS BENTON CARROLL GRANT TIPPECANOE HOWARD CLINTON MADISON DELAWARE MONTGOMERY BOONE HENRY WAYNE PARKE HENDRICKS MARION UNION JOHNSON MONROE BROWN SULLIVAN JENNINGS JACKSON LAWRENCE KNOX WASHINGTON ORANGE CRAWFORD 11-18-16

# Distribution of Kudzu in Indiana

Numbers inside county indicate the number of sites identified in that county

41Counties 176 Sites 184.43 Acres

