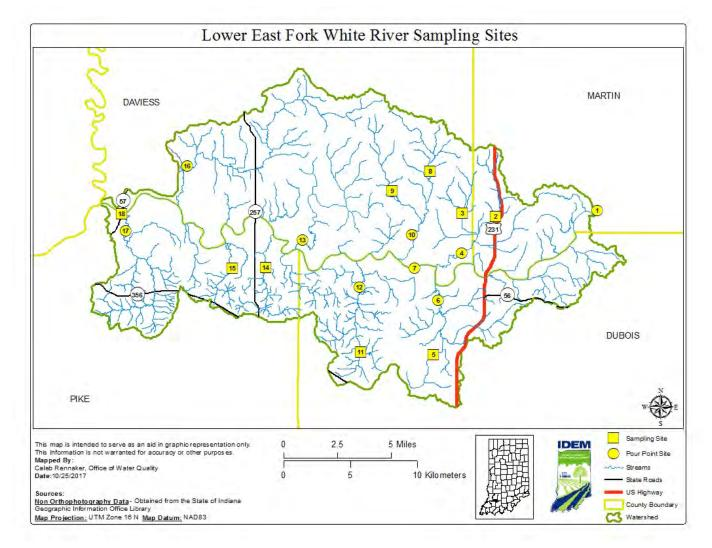
#### Lower East Fork White River TMDL Site Photos



- Numbers on map correspond to the last two digits of the site number. Example: Site 14T-101
- All photos are from spring/summer 2017

# Site 18T-001 (WEL-14-0003) East Fork White River at Abel Hill Rd



## Site 18T-002 (WEL-15-0008) Slate Creek at CR 22

**Downstream** 



# Site 18T-003 (WEL-15-0021) Tributary of Slate Creek at CR 800 S

**Downstream** 



## Site 18T-004 (WEL-15-0007) Slate Creek at CR 1250 E

**Downstream** 



# Site 18T-005 (WEL-15-0011) Mill Creek at N Portersville Rd

**Downstream** 



# Site 18T-006 (WEL-15-0012) Mill Creek at CR 700 N

**Downstream** 



# Site 18T-007 (WEL-15-0010) East Fork White River at CR 1100 E

**Downstream** 

Upstream

NO PHOTO AVAILABLE NO PHOTO AVAILABLE

# Site 18T-008 (WEL-15-0018) Sugar Creek at CR 600 S

**Downstream** 



# Site 18T-009 (WEL-15-0022) West Fork Sugar Creek at CR 700 S

**Downstream** 



# Site 18T-010 (WEL-15-0009) Sugar Creek at CR 900 S

**Downstream** 



# Site 18T-011 (WEL-15-0013) Birch Creek at CR 460 N


**Downstream** 





# Site 18T-012 (WEL-15-0014) Birch Creek at W Portersville Rd

**Downstream** 



## Site 18T-013 (WEL-15-0019) Mud Creek at CR 525 E

**Downstream** 



## Site 18T-014 (WEL-15-0015) Bear Creek at CR 550 N

**Downstream** 



## Site 18T-015 (WEL-15-0016) Beech Creek at CR 550 N

**Downstream** 




# Site 18T-016 (WEL170-0008) Aikman Creek at Alex Hill Rd

**Downstream** 



## Site 18T-017 (WEL-15-0017) Mud Creek at CR 725 N

**Downstream** 



## Site 18T-018 (WEL-15-0020) East Fork White River at SR 57

**Downstream** 

