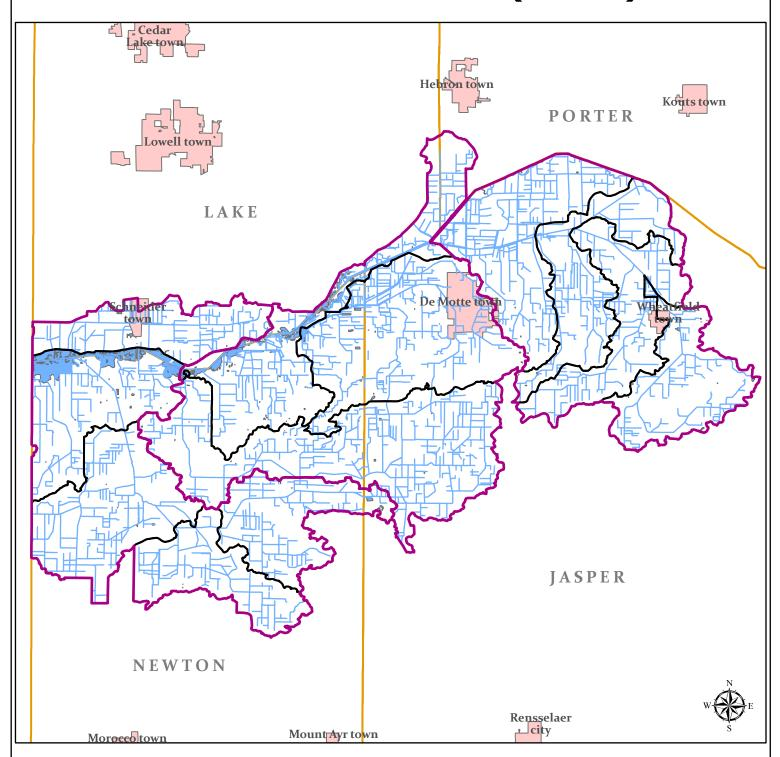
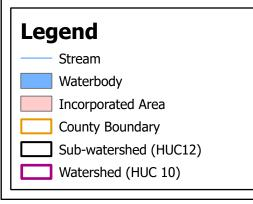
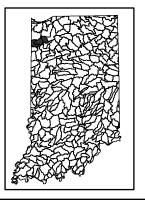
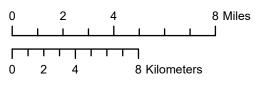
Lower Kankakee WMP (31203)











<u>Data Source</u> - Obtained from the State of Indiana Geographic Information Office Library

<u>Map Projection:</u> UTM Zone 16 N <u>Map Datum:</u> NAD83

Mapped By: Haley Hartenstine, Office of Water Quality **Date:** 11/16/2022